## Tersus UAV PPK Solution



### Cost-effective UAV PPK solution

#### Overview

Tersus UAV PPK solution includes BX306 PPK Receiver, AX3705 Helix Antenna (or AX3703 GNSS Aviation Antenna as another option) and Tersus GeoPix Software. BX306 PPK Receiver supports multi-constellations and dual-frequencies. It has in-built 4GB memory (eMMC) for GNSS observation data recoding. Very small and light AX3705 Helix Antenna and AX3703 GNSS Aviation Antenna are designed for UAV applications.

Tersus GeoPix integrates the functions of GNSS observation post processing, Event Mark interpolation and geotagging in EXIF. By clicking one button after input all necessary data, the software provides the result directly as input for image processing software. Tersus GeoPix is part of Tersus Tool Suite which can be downloaded from Tersus official website.

## **Key Features**

Supports GPS L1/L2, GLONASS L1/L2, and BeiDou B1/B2

Supports 384 channels

Up to 20Hz raw data output

Supports in-built 4GB memory, which makes data collection easy

Log/command compatible with NovAtel protocol

Supports PPS output and event mark input

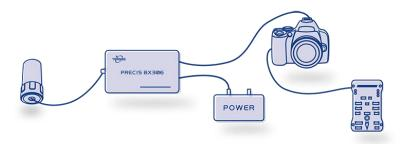
Serial ports with LVTTL

External antenna inputs through SMA connectors

Data output: NMEA-0183 and Tersus binary format

Correction: RTCM 2.x/3.x/CMR/CMR+

Easy to integrate with Pixhawk and other autopilots



Note: If users want to customize the product portfolio, please contact sales@tersus-gnss.com by email.



# Technical Specifications - BX306 PPK Enclosure

## Performance

Signal Tracking: GPS L1/L2, GL0	DNASS L1/L2, BeiDou B1/B2
GNSS Channels:	384
Single Point Positioning Ac  – Horizontal:  – Vertical:	curacy (RMS): 1.5m 3.0m
PPK Positioning Accuracy (  - Horizontal:  - Vertical:	RMS): 10mm+1ppm 15mm+1ppm
Observation Accuracy (zen  – C/A Code:  – P Code:  – Carrier Phase:	ith direction): 10cm 10cm 1mm
Time To First Fix (TTFF):  - Cold Start:  - Warm Start:	<50s <30s
Timing Accuracy (RMS):	20ns
Velocity Accuracy (RMS):	0.03m/s
Initialization (typical):	<10s
Initialization Reliability:	>99.9%
Correction:	RTCM 2.x/3.x/CMR/CMR+
Max. Update Rate:	20Hz
Input Voltage:	5~15V DC
Power Consumption (typic	ral): 3W
Active Antenna Input Impe	edance: 50Ω
Storage:	In-built 4GB memory

## Communication

Serial Ports:	LVTTL x2
COM Baud Rate:	Up to 460800bps
USB Ports:	USB 2.0 device x1
CAN Ports:	ISO/DIS 11898 x1*
PPS Ports:	LVTTL x1
Event Mark:	LVTTL x1
Antenna Connector:	SMA female x1
	·

<sup>\*</sup> This port's function is related to firmware version.

## **Physical**

Size:	95x57x24mm
Weight:	150g
Operating Temperature:	-40°C ~ +85°C





# Technical Specifications - AX3705 Helix Antenna

#### Performance

Frequencies:	GPS L1/L2 GLONASS L1/L2 BeiDou B1/B2
Peak Gain: 1217-1257MHz 1559-1610MHz	2dBi 2.5dBi
Polarization:	RHCP
Axial Ratio:	≤3dB
Impedance:	50Ω
Phase Center Offset:	37.2mm
Phase Center Accuracy:	±3mm

## Mechanical

Size:	ф 27.5x60mm
Connector:	SMA Male
Weight:	≤19g

#### **LNA**

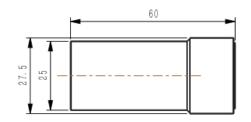
LNA Gain:	33dB(typical)
Noise Figure:	≤1.5dB
Output/Input VSWR:	≤2.0
Operation Voltage:	3.3V~12V DC
Operation Current:	55mA (max)
Group Delay Ripple:	< 15ns

### **Environmental**

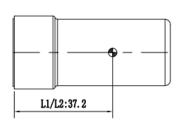
Operating Temperature:	-40°C ~ +70°C
Storage Temperature:	-40°C ~ +70°C
Humidity:	95% not condensing
Dust- & Waterproof:	IP65

## **Structure Overview**













## Technical Specifications - AX3703 GNSS Aviation Antenna

## **Performance**

Frequencies: GPS L1/L2, GLONASS L1/L2	2, BeiDou B1/B2/B3
Peak Gain:	4dBi
Polarization:	RHCP
Axial Ratio:	≤3dB
Azimuth Coverage:	360°
Impedance:	50Ω
Output VSWR:	≤2.0
Phase Center Offset:	20.24mm
Phase Center Accuracy:	±3mm

#### LNA

LNA Gain:	36±2dB
Noise Figure:	≤2.0dB
Output VSWR:	≤2.0
Operation Voltage:	3V~12V DC
Operation Current:	≤45mA
Group Delay:	≤5ns

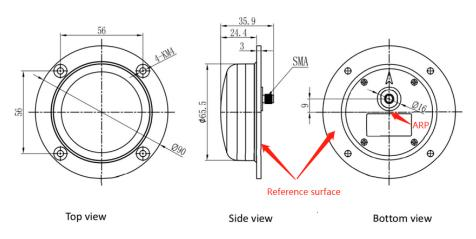
### Mechanical

Dimension:	ф 90x41.5mm
Connector:	SMA Female
Weight:	137g

#### **Environmental**

Operating Temperature:	-40°C ~ +80°C
Storage Temperature:	-55°C ∼ +85°C
Humidity:	95% not condensing
Dust- & Waterproof:	IP67

## **Structure Overview**



Dimension (mm)







## Technical Specifications - Tersus GeoPix

## System Requirements

Operating System:

Microsoft Windows XP, 7, 8, 10 (32-bit and 64-bit)

Processor

Minimum: Intel Core 2.0 DuoRecommended: Intel Core i5

**RAM** 

Minimum: 4GBRecommended: 8GB

Hard Disk

- Minimum: 500GB - Recommended: 1TB

#### **Graphics Card**

- Minimum: Direct X9 compatible integrated graphics
- Recommended: Direct X9 compatible 2GB discrete graphics

## Language Supported

English

#### **Features**

Simple software interface and simple workflow

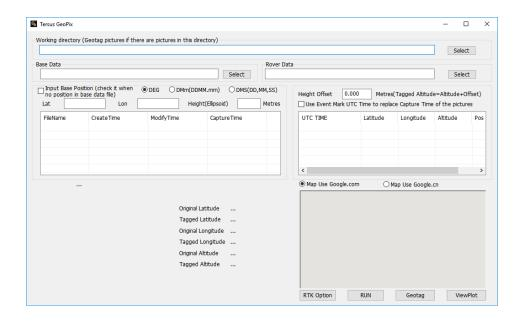
Automatic processing GNSS data and geotagging images by one button click

Shows the result in trajectory plot and the images on online map

Provides PPK result in both EXIF and text file

The result can be directly used by image processing software, i.e., Pix4D, Agrisoft, etc.

Supports Base Station data from CORS or other brands GNSS Receiver, i.e., RTCM3 and RINEX format



Tersus GeoPix main interface

